The role of voivode in the area of flood protection in Poland

JANUSZ ZALESKI
Wroclaw Regional Development Agency/
Odra River Flood Protection Project

Euro-Mediterranean Observatory of State territorial action 27-28-29 October 2011 - Marrakesh – Morocco

Content

- 1. Floods in Poland
- Role of voivode TODAY crises management
- New role of the voivode flood prevention programmes
- Future role of voivode management of water infrastructure
- 5. Conclusions

Flood losses in Poland 1990-2010

- 23,430 billion PLN
- 1,270 billion PLN per year on average
- 98,5% of natural deaster losses
- Data are underestimated !!

Data published by Governmental Crises Center

1997 Flood on Odra River, Wroclaw, Poland



1997 Flood on Odra River Basin Poland









Poland, Kraków, May 17, 2010













Auschwitz, May 18, 2010



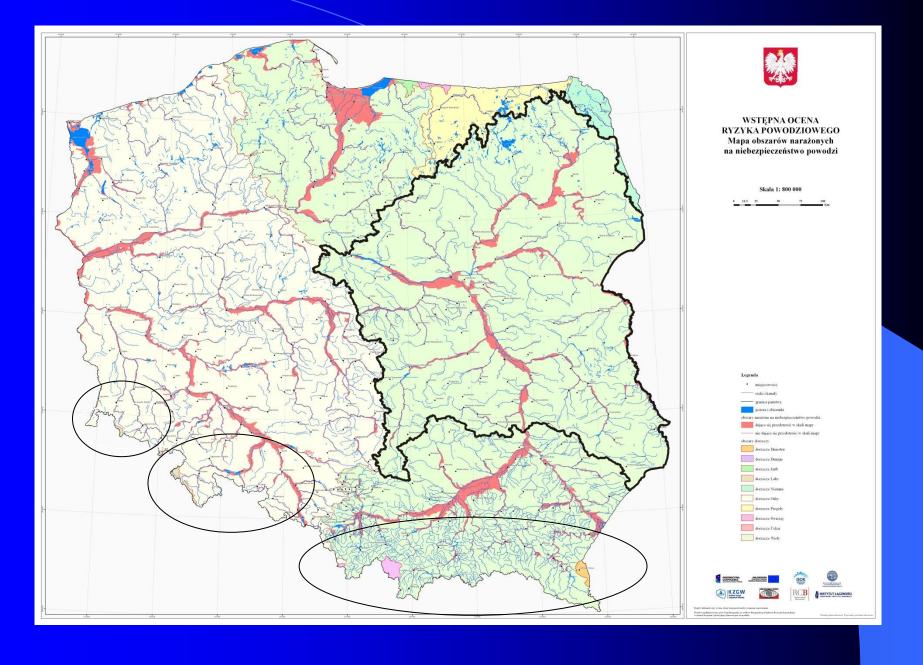
Auschwitz, May 18, 2010



Poland, May 20, 2010



Poland - Map of Areas exposed to flood hazards



Crises management -Auschwitz, May 18, 2010



Crisis management - Vistula River, May 20, 2010



Programme for Odra-2006

Years: 2001 – 2030

Costs: 4 billion PLN (until 2011) + 10,760

billion PLN (until 2030)

Plenipotentiary: Voivode of Lower Silesia

Number of regions: 8



Programme of Flood Protection within the Basin of the Upper Vistula River

Years: 2012 – 2030

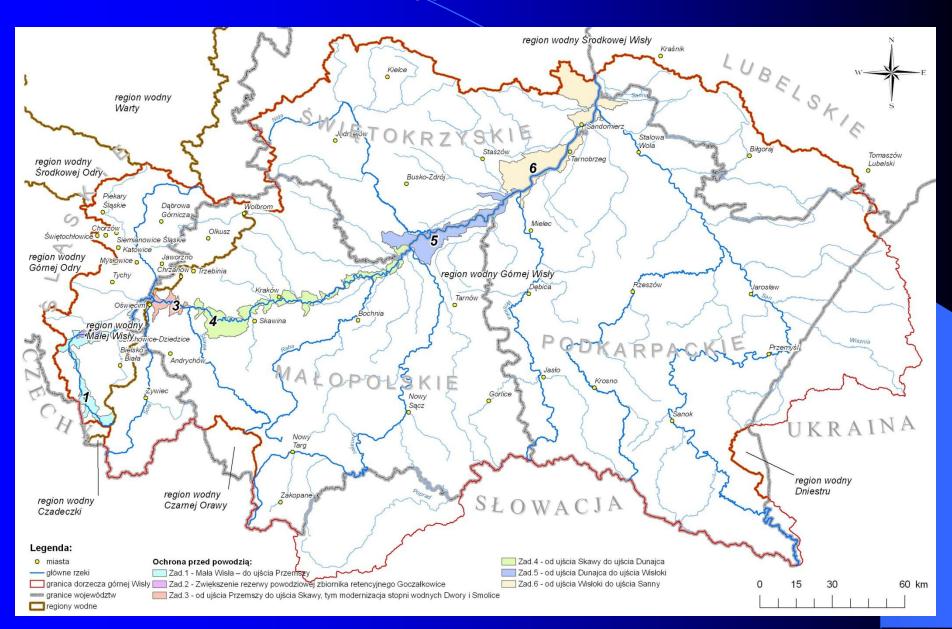
Costs: 13,151 billion PLN

Plenipotentiary: Voivode of Malopolska

Number of regions: 5



Programme of Flood Protection within the Basin of the Upper Vistula River



Programme of Flood Protection within the Basin of the Central Vistula River

Years: 2014 – 2030

Costs: to be established

Plenipotentiary: Voivode of Mazovia

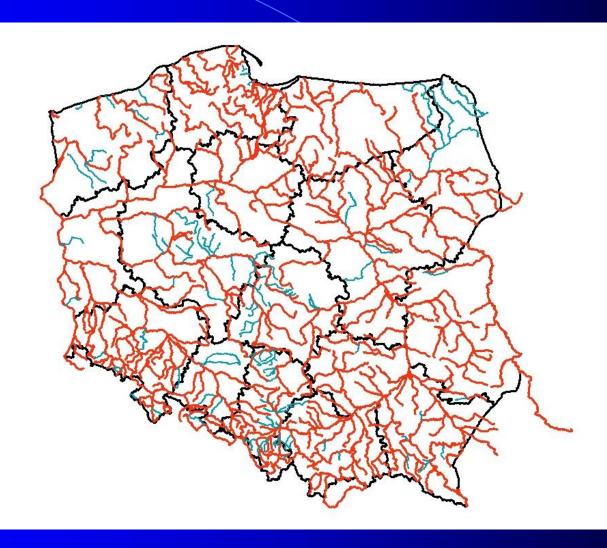
Number of regions: 7



Central Vistula Catchment



Hydrography & administrative division of Poland



POLAND - Administrative divisions/ Regional Water Management Boards





Source: Marta Moskal, Language minorities in Poland at the moment of accession to the EU, 2004

Source: http://kzgw.gov.pl - National Water Management Authority

Polish voivodeships boundaries and hydrographic boundaries of the Regional Water Management Boards



GRANICE WOJEWÓDZTW I HYDROGRAFICZNE GRANICE RZGW

CONCLUSIONS ROLE OF THE VOIVODE TODAY

Crises management in case of flooding

NEW ROLE OF THE VOIVODE

 Implementation of flood protection programmes (only chosen voievodes)

FUTURE ROLE OF THE VOIVODE (discussion in progress)

Management of water infrastructure including dikes

Thank you for your attention

Janusz Zaleski

Wroclaw Regional Development Agency

Kochanowskiego 17 Street, 51-602 Wroclaw, Poland

tel. +48 71 348 30 18 fax: +48 71 348 30 18

E - mail: jzl@warr.pl